

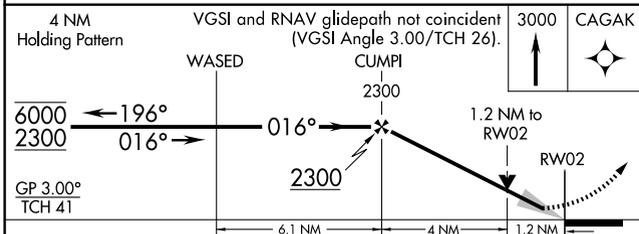
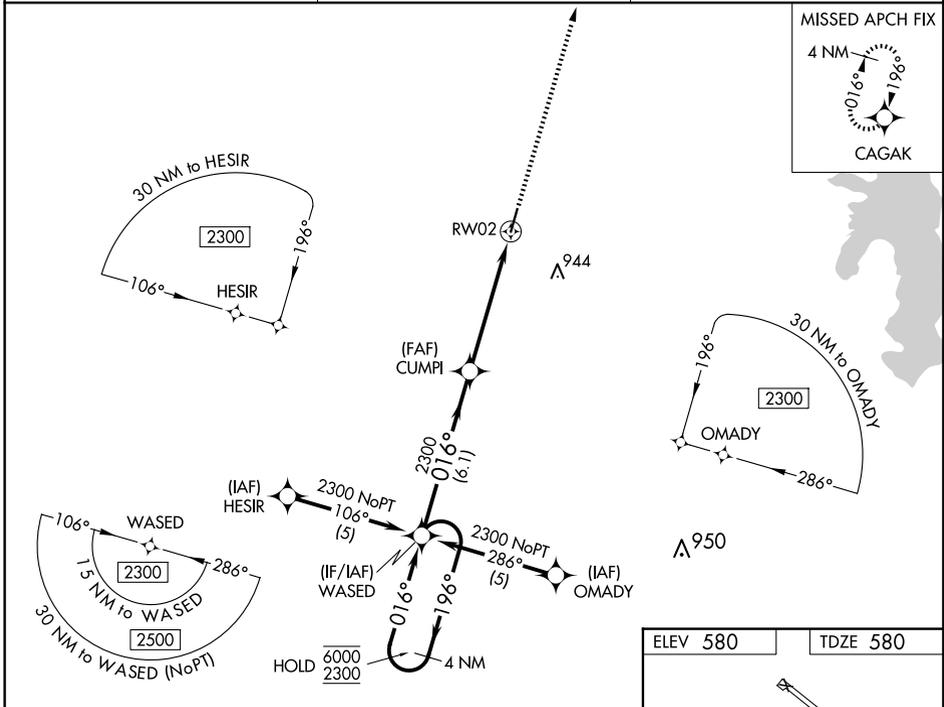
WAAS CH 48817 W02A	APP CRS 016°	Rwy Idg TDZE Apt Elev	5001 580 580
----------------------------------------	------------------------	-----------------------------	-----------------------------------------

RNAV (GPS) RWY 2

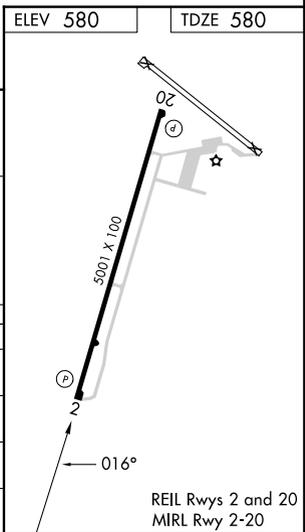
HENRY COUNTY (PHT)

RNP APCH - GPS.	MISSED APPROACH: Climb to 3000 direct CAGAK and hold.
For uncompensated Baro-VNAV systems, LNAV/VNAV NA below -16°C or above 54°C.	

AWOS-3 118.825	MEMPHIS CENTER 134.65 316.15	UNICOM 123.0 (CTAF)
--------------------------	----------------------------------------	-------------------------------



CATEGORY	A	B	C	D
LPV DA		780-3/4	200 (200-3/4)	
LNAV/VNAV DA		1087-13/8	507 (600-13/8)	
LNAV MDA	1020-1	440 (500-1)	1020-1 1/4	440 (500-1 1/4)
CIRCLING	1080-1	500 (500-1)	1300-2 720 (800-2)	1300-2 1/4 720 (800-2 1/4)



SE-1, 23 JAN 2025 to 20 FEB 2025

SE-1, 23 JAN 2025 to 20 FEB 2025